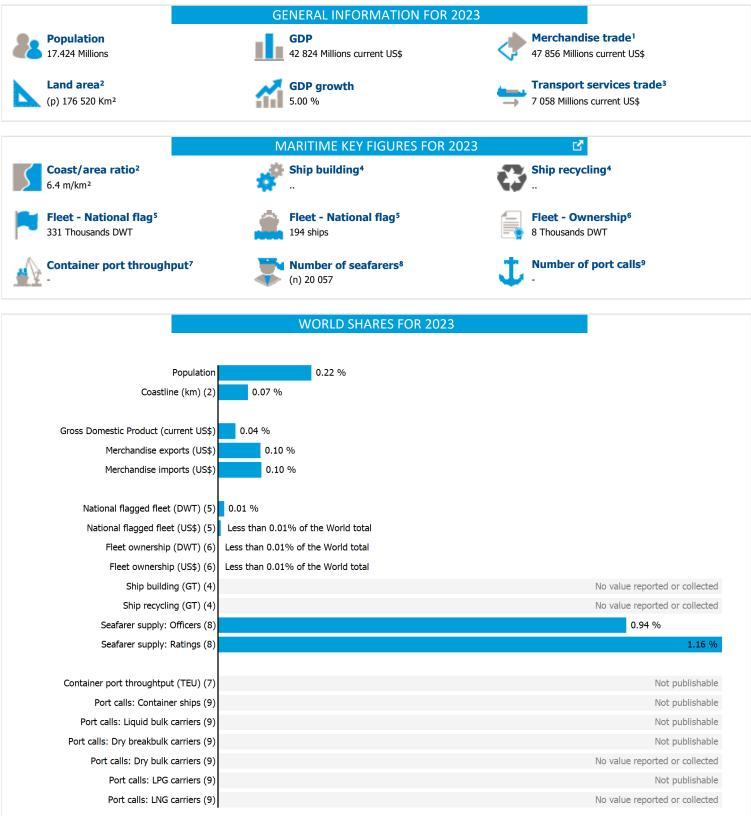
Data Hub

& development

Empowering development through data and statistics

MARITIME PROFILE: CAMBODIA






Services exports by main category 10				
(as % of total services)	2005	2010	2015	2023
Transport	12.2	11.1	10.6	11.2
Travel	75.1	74.9	79.3	73.6
Other services	12.8	14.0	10.1	15.2
Total trade in transport services ¹⁰ (millions of US\$)	2005	2010	2015	2023
Transport services exports	136	226	419	467
Transport services imports	361	604	1 207	1 366

Carrying	capacity	by type	of ship ⁵
	capacity	<i><i><i>a</i>, <i>y</i>, <i>pc</i></i></i>	0. 0

(Thousands DWT)	2005	2010	2015	2023
Total fleet		2 517.0	1 880.8	330.8
Oil tankers		64.4	72.3	36.8
Bulk carriers		368.2	315.0	0.0
General cargo		1 968.3	1 335.9	253.4
Container ships		14.9	34.8	11.0
Other types of ships		101.3	122.8	29.6



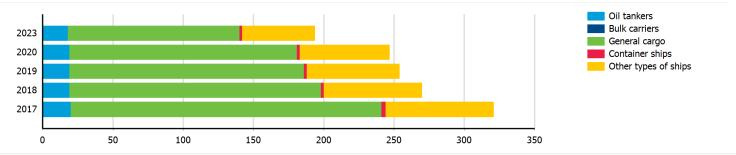
Ľ

+31.1 %

Transport services exports growth rate in 2023

Fleet by type of ship⁵

(Number of ships)



NATIONAL FLEET

CAMBODIA


CAMBODIA

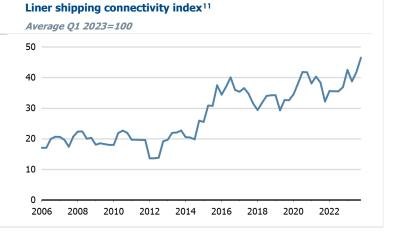
LINER SHIPPING CONNECTIVITY

12

Bilateral connectivity index - Top 10 partners in Q1 2006¹¹

Can only take values between 0 (minimum) and 1 (maximum)





C?

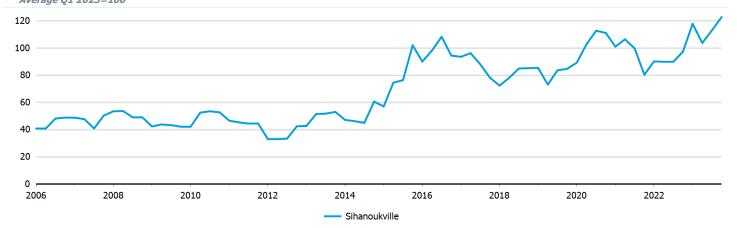
PORT CALLS AND PERFORMANCE

Port calls, time spent in ports, vessel age and size in 2023⁹

	Number of arrivals	Median time in port (days)	Avg age of vessels	Avg size (GT) of vessels	Avg cargo carrying capacity (DWT) per vessel	Avg container carrying capacity (TEU) per container ship	Maximum size (GT) of vessels
All ships	-	-	-	-	-	-	-
Liquid bulk carriers	-	-	-	-	-		-
Liquefied petroleum gas carriers	-	-	-	-	-		-
Liquefied natural gas carriers							
Dry bulk carriers							
Dry breakbulk carriers	-	-	-	-	-		-
Roll-on/ roll-off ships							
Container ships	-	-	-	-		-	-
Passenger ships	-		-	-			-

Port liner shipping connectivity index - Top 5 ports in 2023¹¹

Average Q1 2023=100



CAMBODIA

Source: Detailed data sources are available in the documentation of the corresponding tables in the Data Center (https://unctadstat.unctad.org/datacentre/). A link to these tables is provided in each section of the profile.

Notes:

- 1 Sum of exports and imports.
- 2 Land area refers to the total area of a country excluding area under inland water bodies. It differs from the country area, that includes area under inland water bodies, but excludes offshore territorial waters.
- Coastline length based on data calculated in 2000 from the World Vector Shoreline database at 1:250,000 scale.
- 3 Sum of exports and imports. Statistics presented correspond to the 6th edition of the IMF Balance of Payments and International Investment Position Manual, 2009 (BPM6, 2009).
- 4 Propelled seagoing merchant vessels of 100 GT and above. Source: Clarksons Research (https://www.clarksons.com/services/research/).
- 5 Propelled seagoing merchant vessels of 100 GT and above, on 1 January. Source: Clarksons Research
- (https://www.clarksons.com/services/research/).
- 6 Propelled seagoing merchant vessels of 1000 GT and above, on 1 January. Source: Clarksons Research (https://www.clarksons.com/services/research/).
- 7 UNCTAD Secretariat, derived from various sources including Dynamar B.V. Publications, terminal operators and port authorities.
- 8 Refers to year 2021. Source: BIMCO-ICS Manpower Report 2015 and BIMCO-ICS Seafarer Workforce Report, 2021 edition.
- 9 UNCTAD Secretariat, based on data provided by MarineTraffic (http://marinetraffic.com). Ships of 1000 GT and above.
- 10 Statistics presented correspond to the 6th edition of the IMF Balance of Payments and International Investment Position Manual, 2009 (BPM6, 2009).
- 11 UNCTAD Secretariat, generated from data provided by MDS Transmodal (https://www.mdst.co.uk).
- n Estimated by BIMCO/ICS to be the same figure as in 2010.
- p Estimated. Data refers to 2020.

Symbols for missing values:

- 0 Zero means that the amount is nil or negligible
- .. No value reported or collected
- _ Not applicable
- ... Not available, including no quotation
- # Non-relevant calculation
- Not publishable
- *** Negative accumulation of flows; Value included in regional and global totals

Abbreviations & acronyms:

- DWT: Dead weight tons
- LNG: Liquefied natural gas
- LPG: Liquefied petroleum gas
- GDP: Gross domestic product
- GT: Gross tons
- TEU: Twenty foot equivalent unit

Disclaimer:

The designations employed and the presentation of the material on the UNCTAD Data Hub do not imply the expression of any opinion whatsoever on the part of the secretariat of the United Nations concerning the legal status of any country, territory, city or area, or of its authorities, or concerning the delimitation of its frontiers or boundaries.

Where the designations "economy" or "country or area" appear in texts or tables, they cover regions, countries, territories, cities or areas. The designations "developing", "transition" and "developed" are intended for statistical convenience and do not necessarily express a judgement about the stage reached by a particular economy in the development process.

UNCTAD strives for the highest level of accuracy and is committed to promptly correcting any errors on its part. It does not guarantee or make any express or implied representations regarding the accuracy, reliability, correctness, fitness for use for a particular purpose, or otherwise, whatsoever, of any of the tables in the UNCTAD Data Hub.

Generation date: 15 April 2025