

UNCTADstat

Empowering development through data

GENERAL PROFILE: UNITED STATES VIRGIN ISLANDS


















No data available

No data available

INTERNA	TIONAL TRADE	IN SERVICES	ď	
Total trade in services ²				
(millions of US\$)	2005	2010	2015	2023
Services exports				
Services imports				
Services trade balance				
Services exports by main ca	tegory ²			
(as % of total services)	2005	2010	2015	2023
Transport				
Travel				
Other services				

TRADE INDICES	ď
No data available	

	E	CONOMIC T	RENDS		ď
Economic indicators					
(millions of US\$ unless otherwise specified)	2005	2010	2015	2023	
GDP, current		••	••		
GDP per capita, current US\$					
Real GDP growth, y-on-y, %					
Current account balance, % of GDP					
Exchange rate (/US\$)	1.000	1.000	1.000		



(as % of total GDP)

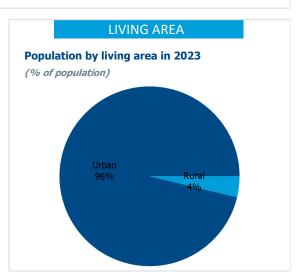
No data available

UNITED STATES VIRGIN ISLANDS

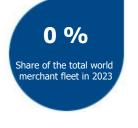
	FDI AND EXT	ERNAL FINA	NCIAL RESO	URCES	C [*]
Financial flows					
(millions of US\$ unless otherwise specified)	2005	2010	2015	2023	· · · · · · · · · · · · · · · · · · ·
FDI inflows					
FDI outflows					FDI outflows as % of in 2023
Personal remittances, % of GDP					11 2025
Financial flows trends					
(millions of US\$)					

No data available

TRADI	IN GOODS AND	SERVICES	G"	
Γrade balance indicators²				
(as % and index)	2005	2010	2015	2023
Balance, % of GDP				
Balance, % of imports				
Normalized balance				
Trade openness ²				
(sum of imports and exports a	s % of GDP)			
	No data avail	able		



	OTHER INDIC	ATORS		ď
aritime transport indicators				
	2005	2010	2015	2023
Merchant fleet, national flag (thousands of DWT)				2
Container port throughput (TEU)				
nformation economy indicators				
s % of)	2005	2010	2015	2023
hare of ICT goods, % of total exports				
hare of ICT goods, % of total imports				
hare of workforce involved in the ICT sector				



UNITED STATES VIRGIN ISLANDS

Source: UNCTADstat (http://unctadstat.unctad.org)

Notes:

- Land area refers to the total area of a country excluding area under inland water bodies. It differs from the country area, that includes area under inland water bodies, but excludes offshore territorial waters.
- 2 Statistics presented correspond to the 6th edition of the IMF Balance of Payments and International Investment Position Manual (BPM6, 2009).
- q Estimated. Data refers to 2020.

Symbols for missing values:

- O Zero means that the amount is nil or negligible
- .. No value reported or collected
- _ Not applicable
- ... Not available, including no quotation
- # Non-relevant calculation
- Not publishable
- *** Negative accumulation of flows; Value included in regional and global totals

Abbreviations & acronyms:

DWT: Dead weight tons

FDI: Foreign direct investment GDP: Gross domestic product

ICT: Information and communication technology

TEU: Twenty foot equivalent unit

US\$: United States dollar

Disclaimer:

The designations employed and the presentation of the material on UNCTADstat do not imply the expression of any opinion whatsoever on the part of the secretariat of the United Nations concerning the legal status of any country, territory, city or area, or of its authorities, or concerning the delimitation of its frontiers or boundaries.

Where the designations "economy" or "country or area" appear in texts or tables, they cover regions, countries, territories, cities or areas.

UNCTAD strives for the highest level of accuracy and is committed to promptly correcting any errors on its part. It does not guarantee or make any express or implied representations regarding the accuracy, reliability, correctness, fitness for use for a particular purpose, or otherwise, whatsoever, of any of the tables in UNCTADstat.

Generation date: 11 October 2024